

ACTIONS

A. SIGNAGE

Signage is to provide comdor / reserve names & directional, compliance & interpretive information as required (Refer Action 31). Directional signage may include points of interest such as fitness trail, golf club, creek crossing. & declare the reserve as a Wildife Protection Area if considered. (Refer Action 6).

B. BUSH RESTORATION & HABITAT PROTECTION

Expand the weed eradication & prevention program along South Creek & with the reserve (Refer Action 5).

Undertake an assessment of the reserve to identify potential new areas for bush & habitat restoration. Develop restoration plans for these new areas & any identified endangered communities & remnant habitat areas within the reserve. (Refer Action 2 & 3).

C. CREEK LINE

Improve & stabilise the creek as outlined in the Floodplain Risk Management Studies & Plans & the Warringah Creek Management Study (Refer Action 7).

D. EASTERN PATHWAY (SOUTH CREEK RESERVE)

As part of the shared track network develop a pathway in South Creek Reserve. To be located on the eastern perimeter adjacent to South Creek Rd. (Refer Action 23).

E. WESTERN PATHWAY (SOUTH CREEK RESERVE)

As part of the shared track network develop a pathway in South Creek. Western pathway is located on the western perimeter of the reserve & joins the Golf Club path. (Refer Action 23).

F. SHARED ACCESS PATHWAY (SOUTH CREEK FORESHORE)

As part of the shared track network develop a pathway in South Creek Foreshore. As per 2003/0856 DA Cromer Golf Club is to develop a shared pathway through the South Creek Foreshore land & linking to the Council owned South Creek Reserve land south of the Golf Club. (Refer Action 24).

G. PROPOSED CROSSING / BOARDWALK

Provide a bridge or boardwalk crossing over South Creek in the most favourable location. Structure could feature viewing platforms/hides for observing wetland. (Refer Action 28)

H. ENCROACHMENTS & RUBBISH DUMPING

Develop and implement a program to inform residents of the illegality & impact of dumping and encroachment on public land. This may include increased surveillance and relevant regulatory action. (Refer Action 18 & 53).

L. ROAD CROSSING

Develop appropriate road crossings on Toronto Ave to link proposed pathways & reserve (Refer Action 23).

J. EXISTING WEIR

Under take an environmental impact study regarding the removal of the weir and pumping station in South Creek Foreshore. Remove these structures if recommended. (Refer Action 9).

K. CAR PARKING

Formal paraflel car parking is to be developed at various sections along South Creek Road adjacent. to South Creek Reserve in conjunction with the shared cycle/walking track. (Refer Action 36).

L STH CREEK FORESHORE LAND

Investigate obtaining control of the South Creek Foreshore land and the actual creek & establish an agreement with the Golf Club regarding the use of the land. (Refer Action 14 & 15)

M. MAIN ENTRY POINTS

identify and develop two main entry points to South Creek Foreshore. This could include an entrance from Toronto Ave and a bridge entry from South Creek Reserve. (Refer Action 28).

N. NATURAL AREA BUFFERS

The land is to be managed as a Natural area. All replanting & restoration will be at a measured distance from neighbouring homes leaving a buffer between the vegetation & the houses. Refer Section 5.4

O. FLOOD RISK MANAGEMENT

This area has been identified as requiring works to lower the risk of flooding. The actual works are outlined in the South Creek Floodplain Risk Management Plan (Refer Action 7).

South Creek Reserve & South Creek Foreshore (South)

LEGEND

NATURAL BUSHLAND: To be retained & protected. SOUTH CREEK FORESHORE

SHARED PATH. Refer actions.

SOUTH CREEK RESERVE AREA

PROPOSED CAR PARKING: Refer actions.

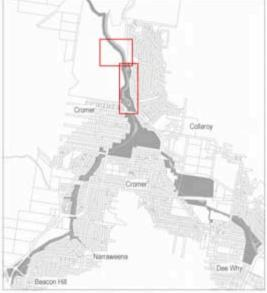
PROPOSED PATH


Cromer Golf Club to build

CROMER GOLF CLUB AREA PROPOSED SIGNAGE

SOUTH CREEK PROPOSED CROSSING. Refer actions.

LOCALITY PLAN





Warringah Council

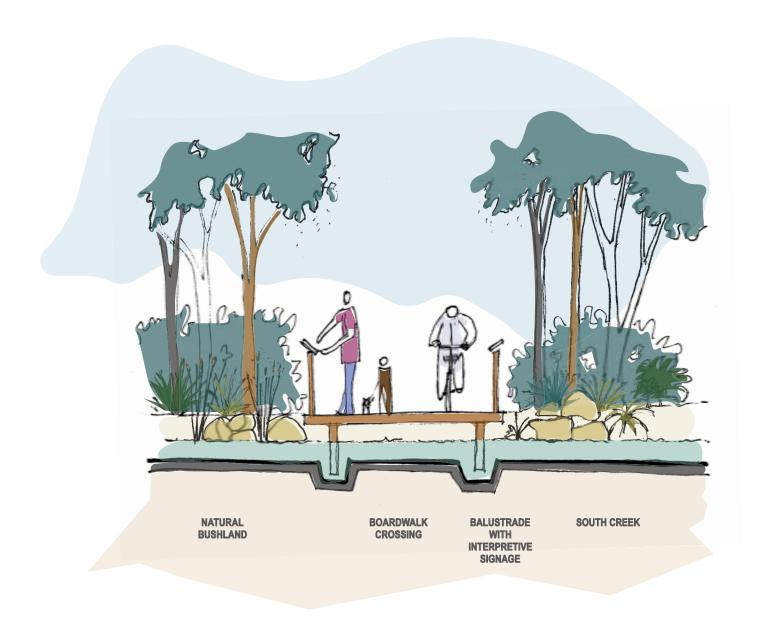
Dee Why Valley & South Creek Open Space Corridor

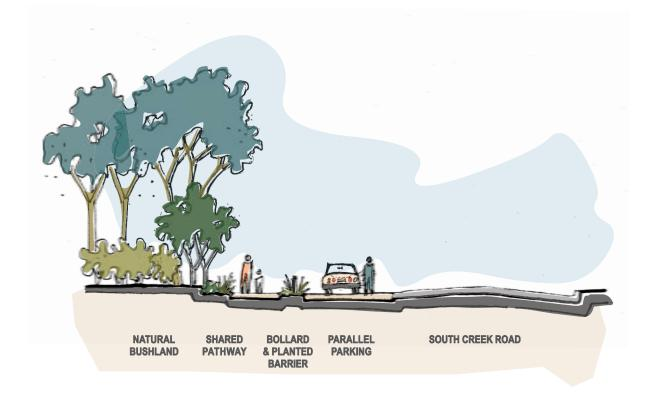
AD0701-07 1:2000 @ A3

AD0701 May 2008



South Creek Reserve





2 TYPICAL SECTION: BOARDWALK - CROSSING

3 TYPCIAL SECTION: ON-STREET PARKING AT SOUTH CREEK ROAD

ayling drury landscape architecture

FOR Warringah Council

Dee Why Valley & South Creek Open Space Corridor

AD0701

AD0701-08 scale not to

not to scale

May 2008

ACTIONS

A. SIGNAGE

Signage is to provide corridor / reserve names & directional, compliance & interpretive information as required (Refer Action 31). Directional signage may include points of interest such as the picnic area & existing bridge Directional signage may declare the reserve as a Wildlife Protection Area if considered. (Refer Action 6).

B. BUSH RESTORATION & HABITAT PROTECTION

Expand the weed eradication & prevention program along South Creek & with the reserve (Refer Action 5).

Undertake an assessment of the reserve to identify potential new areas for bush & habitat restoration. Develop restoration plans for these new areas & any identified endangered communities & remnant habitat areas within the reserve. (Refer Action 2 & 3).

C. CREEK LINE

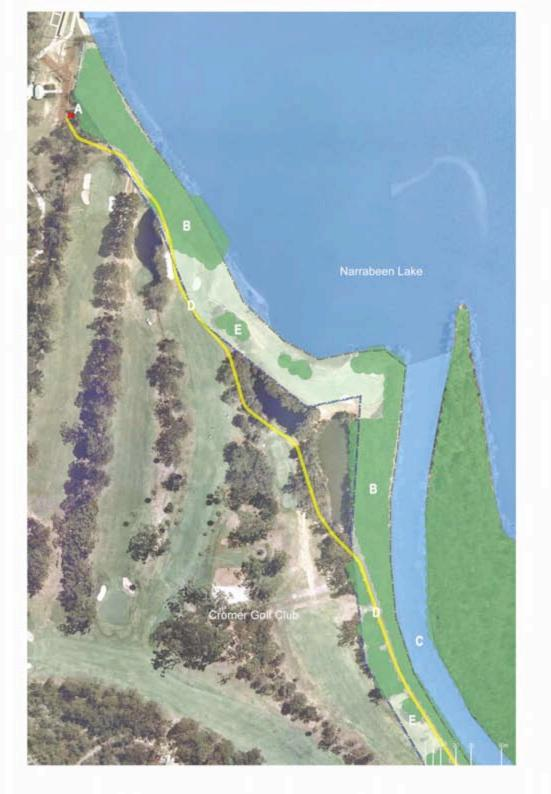
Improve & stabilise the creek as outlined in the Albodylain Aliak Management Studies & Plans & the Warringah Creek Management Study (Refer Action 7).

D. SHARED ACCESS PATHWAY

As per 2003/0856 DA Cromer Golf Club is to develop a shared pathway through the South Creek Foreshore land linking to the main shared pathways in Council owned South Creek Reserve land south of the Golf Club. (Refer Action 24).

E. STH CREEK FORESHORE LAND OWNERSHIP & USE

Investigate obtaining control of the South Creek Foreshore land and the actual creek. If trusteeship is acquired a lease, licence or similar agreement is to be established with the Golf Club regarding the use of the land. (Refer Action 14 & 15).



South Creek Foreshore (North)

LEGEND

NATURAL BUSHLAND: To be retained & protected.



PROPOSED PATH: Cromer Golf Club to build.

SOUTH CREEK FORESHORE AREA.

PROPOSED SIGNAGE

CROMER GOLF CLUB AREA



SOUTH CREEK Refer actions.

LOCALITY PLAN



ayling drury landscape architecture

Warringah Council

AD0701-09

Dee Why Valley & South Creek Open Space Corridor

1:2000 @ A3

AD0701 May 2008